### THE COUNCIL OF THE BOROUGH OF MIDDLESBROUGH (CENTRAL & NORTH AREA) (WAITING AND LOADING AND PARKING PLACES) (CONSOLIDATION) ORDER 2022 AMENDMENT ORDER No 1 2022,

#### &

### THE COUNCIL OF THE BOROUGH OF MIDDLESBROUGH (TRAFFIC MOVEMENTS) (CONSOLIDATION) ORDER 2022 AMENDMENT ORDER No 1 2022

The Council of the Borough of Middlesbrough ("the Council") in exercise of its powers under Sections 1, 2, 3, 32, 35, 45, 46, 46A, 47, 49, 51 and 53 and Part IV of Schedule 9 to the Road Traffic Regulation Act 1984 and all other enabling powers and after consultation with the Chief Officer of Police in accordance with Part III of Schedule 9 of the Act hereby make the following Order:

The Order will:

- come into operation on [ 12<sup>M</sup> September 2022] and be cited as The Council of the Borough of Middlesbrough (Central & North Area) (Waiting and Loading and Parking Places) (Consolidation) Order 2022 Amendment Order No 1 2022 & The Council of the Borough of Middlesbrough (Traffic Movements) (Consolidation) Order 2022 Amendment Order No 1 2022;
- amend the Schedules of The Council of the Borough of Middlesbrough (Central & North Area) (Waiting and Loading and Parking Places) (Consolidation) Order 2022 as listed in the First Schedule hereto; and
- amend the Schedules of The Council of the Borough of Middlesbrough (Traffic Movements) (Consolidation) Order 2022 as listed in the Second Schedule hereto.

Exemptions to Articles 2 and 3 above will apply to any vehicle to be used for emergency purposes by the fire brigade, ambulance or police.

### THE COMMON SEAL of THE COUNCIL OF THE BOROUGH OF MIDDLESBROUGH was

Affixed hereto this  $[31^{st}]$  day of [August ] 20[22] in the presence of:

JOHN SWALES

Authorised Signatory



### FIRST SCHEDULE

The following Schedules of The Council of the Borough of Middlesbrough (Central & North Area) (Waiting and Loading and Parking Places) (Consolidation) Order 2022 are amended as follows:

ltem No.	Column 1 Length of Road	Column 2 Days of operation	Column 3 Hours of operation
467	CORAL STREET	All Days	All Hours
	(both sides)		
	5 V.		
	For the entire length of the road		
526	DIAMOND ROAD	All Days	All Hours
	(west side)		
	From the north kerbline of Princes Road for a		
	distance of 20m in a northerly direction		
527	DIAMOND ROAD	All Days	All Hours
	(west side)		
	From the north kerbline of Coral Street for a		
	distance of 43m in a northerly direction.		
533	DIAMOND ROAD	All Days	All Hours
	(west side)		
	From a point 27 metres north of the northern		
	kerbline of Windsor Street to a point 34.5 metres		
	north of the northern kerbline of Windsor Street		
534	DIAMOND ROAD	All Days	All Hours
	(west side)		
	From the north-eastern kerbline of Kingston Street		
	to a point 7 metres north of the north-eastern		
	kerbline of Kingston Street following the kerbline of		
	the build-out		
535	DIAMOND ROAD	All Days	All Hours
	(west side)		
	From the south-western kerbline of Windsor Street	-	
	to a point 4 metres south of the south-western		
	kerbline of Windsor Street following the kerbline		

### (1) The following items are deleted from Schedule 1 – No Waiting:

536	DIAMOND ROAD (west side)	All Days	All Hours
	From the north-eastern kerbline of Windsor Street		
	to a point 7 metres north of the north- eastern		
	kerbline of Windsor Street following the kerbline of		
	the build-out		
537	DIAMOND ROAD	All Days	All Hours
	(west side)		
	From the south-western kerbline of Coral Street to		
	a point 3.5 metres south of the south-western		
	kerbline of Coral Street		
736	FLEETHAM STREET	All Days	All Hours
	(both sides)		
	For the entire length of the road including the		
	turning head		
965	KINGSTON STREET	All Days	All Hours
	(all sides)		
	For the entire length of the road including the		
	turning head		. *
1053	MANOR STREET – SECTION ACCESSES FROM	All Days	All Hours
	PRINCESS ROAD		
	(all sides)		
	For the entire length of the road including the	21	
	turning head		
1054	MANOR STREET – SECTION ACCESSES FROM	All Days	All Hours
	WAVERLEY STREET		
	(all sides)		
	For the entire length of the road including the		
	turning head		
1313	PRINCES ROAD	All Days	All Hours
	(west side)		
	From the northern kerbline of Waverley Street to a		
	point 3.2 metres north of the northern kerbline of		
	Waverley Street		
1314			
1314	PRINCES ROAD	All Days	All Hours

	From a point 32 metres north of the northern		
	kerbline of Waverley Street to a point 36 metres		
	north of the northern kerbline of Waverley Street		
1315	PRINCES ROAD	All Days	All Hours
	(west side)		
	10		
	From a point 42.7 metres north of the northern		2.2.2
	kerbline of Waverley Street to a point 45.6 metres		
	north of the northern kerbline of Waverley Street		2
1316	PRINCES ROAD	All Days	All Hours
	(west side)		
	From a point 74.2 metres north of the northern		21
	kerbline of Waverley Street to a point 77.1 metres		
	north of the northern kerbline of Waverley Street		
1317	PRINCES ROAD	All Days	All Hours
	(west side)		
	From a point 84.3 metres north of the northern	~	
	kerbline of Waverley Street to a point 87.2 metres		
	north of the northern kerbline of Waverley Street		
1318	PRINCES ROAD	All Days	All Hours
	(west side)		
	From a point 115.1 metres north of the northern		
	kerbline of Waverley Street to the southern		
4040	kerbline of Walpole Street		
1319	PRINCES ROAD	All Days	All Hours
	(west side)		
	From the porthern kerbling of Walpole Street to a	*	
	From the northern kerbline of Walpole Street to a point 3.9 metres north of the northern kerbline of	i i	
	Walpole Street		
1320	PRINCES ROAD	All Days	All Hours
1020	(west side)	All Days	Airriours
	From a point 29.3 metres north of the northern		
	kerbline of Walpole Street to the western kerbline		
	of Fleetham Street		
1321	PRINCES ROAD	All Days	All Hours
	(west side)		
	,,		
	From the eastern kerbline of Fleetham Street to the		
	western kerbline of Diamond Road	1	

1324	PRINCES ROAD	Monday to	8 a.m. to 6 p.m.
z	(north side)	Saturday	
	from a point 47 metres west of the western kerbline	Inclusive	1
	of Linthorpe Road to the east kerbline of Diamond		(n.
	Road		
1503	SUSSEX STREET	All Days	All Hours
	(east side)		
	From the north kerbline of Bridge Street West to a		
	point 91.7 metres north of the north kerbline of		
	Bridge Street West.		
1504	SUSSEX STREET - NORTH SECTION	All Days	All Hours
	(West side)		
	From the Junction with Gosford St for the		
	remainder of the North section of Sussex St		
1505	SUSSEX STREET – NORTH SECTION	All Days	All Hours
	(East side)	,	
	From the junction with Gosford St to a point 10.6m		
	South of that junction	с. П	
1506	SUSSEX STREET - NORTH SECTION	All Days	All Hours
	(East side)		
	From a point 28.3m South of the southern kerb line		
	of Gosford St to a point 42.6m South of that kerb		
	line		
1507	SUSSEX STREET - NORTH SECTION	All Days	All Hours
	(East side)		
	France a paint CO due Cauth of the Cauthern had		
	From a point 60.4m South of the Southern kerb line of Gosford St to a point 74.9m South of that		
	kerb line		
1508	SUSSEX STREET	All Days	All Hours
1000	(west side)	/ III Days	
	from the north kerbline of Station Street to a point		
	17 metres north of the northern kerbline of Station		
	Street		
1555	UNION STREET	All Days	All Hours
	(south side)		
	from the south kerbline of Borough Road to a point		

	12 metres south of the southern kerbline of		
1620	Borough Road WARREN STREET – SECTION ACCESSED FROM WALPOLE STREET	All Days	All Hours
	(all sides)		
	For the entire length of the road including the turning head		
1621	WARREN STREET – SECTION ACCESSED OFF PRINCES ROAD	All Days	All Hours
	(all sides)	· ·	
	For the entire length of the road including the turning head		
1656	WAVERLEY STREET - SECTION ACCESSED OFF PRINCES ROAD	All Days	All Hours
	(east side)		έ.
	From the north-western kerbline of Princes Road to a point 53.5 metres north-west of the north –		
	western kerbline of Princes Road		
1657	WAVERLEY STREET – SECTION ACCESSED OFF PRINCES ROAD	All Days	All Hours
	(west side)		
	From the north-western kerbline of Princes Road to		
	a point 9metres north-west of the north-western kerbline of Princes Road		
1658	WAVERLEY STREET – SECTION ACCESSED OFF PRINCES ROAD	All Days	All Hours
	(north-eastern side)		а.
	From a point 48.5 metres north-west of the north- western kerbline of Princes Road for a distance of		
	20 metres in a northerly then easterly direction		
1659	WAVERLEY STREET – SECTION ACCESSED OFF UNION STREET	All Days	All Hours
	(north-eastern side)	X	
	From the south-eastern kerbline of Union Street to		
	a point 36 metres south-east of the south-eastern kerbline of Union Street		
1660	WAVERLEY STREET - SECTION ACCESSED OFF UNION STREET	All Days	All Hours
	(north - eastern side)		

	From a point 68 metres south-east of the south-		
	eastern kerbline of Union Street for a distance of		
	29 metres in a south-easterly then westerly		
	direction including the turning head		
1661	WAVERLEY STREET – SECTION ACCESSED	All Days	All Hours
	OFF UNION STREET		
	(south-western side)		
	From the south-eastern kerbline of Union Street to		
	a point 5 metres south-east of the south-eastern		
	kerbline of Union Street		
1662	WAVERLEY STREET – SECTION ACCESSED	All Days	All Hours
	OFF UNION STREET (south-western side)		
	From a point 22.5 metres south-east of the south-		
	eastern kerbline of Union Street to a point		
	37metres south-east of the south-eastern kerbline		
	of Union Street		
1663	WAVERLEY STREET – SECTION ACCESSED	All Days	All Hours
	OFF UNION STREET		
	(south-western side)		
	From a point 72 metres south-east of the south-		
	eastern kerbline of Union Street for a distance of		
	19 metres in a south-easterly direction following		
	the kerbline to include the turning head		
1732	WINDSOR STREET (both sides)	All Days	All Hours
	For the entire length of the road		

## (2) The following items are added to Schedule 1 – No Waiting:

ltem No.	Column 1 Length of Road	Column 2 Days of operation	Column 3 Hours of operation
1788	ABINGDON ROAD (east side)	All Days	All Hours
	From the northern kerbline of Southfield Road to a point 15.5 metres north of the northern kerbline of Southfield Road	6	
1789	ABINGDON ROAD (east side)	All Days	All Hours

	From a point 52 metres north of the northern		
	kerbline of Southfield Road to a point 67.5 metres		
	north of the northern kerbline of Southfield Road		
790	ABINGDON ROAD	All Days	All Hours
	(east side)		
	From a point 204.5 metres north of the northern		
	kerbline of Southfield Road to a point 213 metres		
	north of the northern kerbline of Southfield Road		
1791	ABINGDON ROAD	All Days	All Hours
	(east side)		
	From the northern kerbline of Borough Road to a		
	point 19 metres north of the northern kerbline of		
	Borough Road		
1792	ABINGDON ROAD	All Days	All Hours
	(east side)		
	· · · · · · · · · · · · · · · · · · ·		
	From a point 69.5 metres north of the northern		
	kerbline of Borough Road to a point 77.5 metres	3	
	north of the northern kerbline of Borough Road		
1793	ABINGDON ROAD	All Days	All Hours
	(east side)		
	From the southern kerbline of Grange Road to a		
	point 18 metres south of the southern kerbline of		
	Grange Road		
1794	ABINGDON ROAD	All Days	All Hours
	(west side)		
	From the northern kerbline of Southfield Road to a	2. 1. 1.	
	point 15 metres north of the northern kerbline of		
	Southfield Road		
1795	ABINGDON ROAD	All Days	All Hours
	(west side)		
	From a point 73 metres north of the northern		
	kerbline of Southfield Road to the southern	19	
4 3 6 6	kerbline of Clarendon Road		
1796	ABINGDON ROAD	All Days	All Hours
	(west side)		
	From the northern Kerbling of Clerender Deed to a		
	From the northern kerbline of Clarendon Road to a		
	point 22 metres north of the northern kerbline of Clarendon Road		

1797	ABINGDON ROAD	All Days	All Hours
	(west side)		
	From a point 124.6 metres north of the northern		
	kerbline of Clarendon Road for a distance of 18		
	metres in a northerly then easterly direction		
	following the kerbline, including the turning head		
1798	ABINGDON ROAD		All Hours
1790		All Days	
	(west side)		
	From the porthern kerbling of Borough Boad to a		
	From the northern kerbline of Borough Road to a		
	point 18.5 metres north of the northern kerbline of		
1799	Borough Road ABINGDON ROAD		A
1799		All Days	All Hours
	(west side)		
	From a point 95 metres north of the northern	2	
	kerbline of Borough Road to the southern kerbline		
	of Grange Road		
1800	CHAPLIN LANE	All Days	All Hours
	(both sides)	/ Days	
	From the eastern kerbline of Waverley Street to a		
	pint 6 metres east of the eastern kerbline of		
	Chaplin Lane		
1801	DIAMOND ROAD	All Days	All Hours
	(north side)		
	From a point 113 metres north of the northern		
	kerbline of Peel Street for a distance of 8 metres in		
	a westerly direction		
1802	DIAMOND ROAD	All Days	All Hours
	(west side)	ŝ.	
		FC .	
	From a point 107 metres north-east of the		+
	extended northern kerbline of Peel Street to a point	1	
	93 metres north-east of the extended northern		
	kerbline of Peel Street		
1803	DIAMOND ROAD	All Days	All Hours
	(west side)	<i>a</i>	
	From a point 92 metros north aget of the systemded		
	From a point 82 metres north-east of the extended		
	northern kerbline of Peel Street to a point 76 metres north-east of the extended northern		
	kerbline of Peel Street		

1804	DIAMOND ROAD	All Days	All Hours
	(west side)		
	From a point 64 metres north-east of the extended		
	northern kerbline of Peel Street to a point 32		
	metres north-east of the extended northern		
	kerbline of Peel Street		
1805	DIAMOND ROAD	All Days	All Hours
	(west side)		
	From a point 22 metres north-east of the extended		
	northern kerbline of Peel Street to a point 17		
	metres north-east of the extended northern		
	kerbline of Peel Street		
1806	DIAMOND ROAD	All Days	All Hours
	(west side)		
	From a point 4 metres north-east of the extended		
	northern kerbline of Peel Street to a point 4 metres		
	south west of the extended northern kerbline of		
	Peel Street		
1807	DIAMOND ROAD	All Days	All Hours
	(west side)		
	From a point 14 metres south-west of the southern		
	kerbline of Peel Street to a point 36 metres south-		÷
	west of the southern kerbline of Peel Street		
1808	DIAMOND ROAD	All Days	All Hours
	(west side)		
	From a point 53 metres south-west of the southern		
	kerbline of Peel Street to a point 56 metres south-		
	west of the southern kerbline of Peel Street		
1809	DIAMOND ROAD	All Days	All Hours
	(south side)		
	From a point 18 metres south-west of the southern		
	kerbline of Palmer Street for a distance of 8 metres		2
	in a westerly direction		
1810	ELSTONE ROAD	Monday to	8.00am to
	(both sides)	Saturday	6.00pm
	From the southern kerbline of Duncombe Road to		
	a point 12 metres south of the southern kerbline of		
	Duncombe Road		

1811	GILKES STREET – PEDESTRIANISED AREA (all sides)	All Days	All Hours
	An area bounded by Linthorpe Road	2 A 4	2.8
	(pedestrianised area) to the east, the side of property No 57-67 Linthorpe Road to the north, Newport Crescent to the west and Whin Street to the south		з
812	GRANGE ROAD – TAXI RANK (south side)	All Days	All Hours
	Area south of Grange Road, from a point 43 metres west of the western kerbline of Fairbridge Street to a point 33 metres west of the western		·#
	kerbline of Fairbridge Street, around the rank for a total distance of 86 metres	~	
813	MOLAM CLOSE (both sides)	All Days	All Hours
	From the southern kerbline of Union Street to a point 6 metres south of the southern kerbline of Union Street		
1814	PARSONS DRIVE (both sides)	All Days	All Hours
	From the southern kerbline of Union Street to a point 6 metres south of the southern kerbline of Union Street		e)
1815	PRINCES ROAD (north-west side)	All Days	All Hours
	From the eastern kerbline of Waverley Street to a point 46 metres east of the eastern kerbline of Waverley Street		
1816	PRINCES ROAD (north-west side)	All Days	All Hours
	From a point 52 metres east of the eastern kerbline of Waverley Street to a point 62 metres east of the eastern kerbline of Waverley Street	¢	
1817	PRINCES ROAD (north-west side)	All Days	All Hours
	From a point 69 metres east of the eastern kerbline of Waverley Street to a point 79 metres east of the eastern kerbline of Waverley Street		

1818	PRINCES ROAD (north-west side)	All Days	All Hours
	From a point 101 metres east of the eastern		
	kerbline of Waverley Street to the junction with the		
	northern kerbline of Princes Road		
1819	PRINCES ROAD	Monday to	8.00am to
	(north side)	Saturday	6.00pm
		<b>,</b>	
	From a point 47 metres west of the western		
	kerbline of Linthorpe Road to the junction with the	A	
	north-western kerbline of Princes Road		
1820	SUSSEX STREET	All Days	All Hours
	(east side)		
	From the southern kerbline of Gosford Street to a		
	point 11 metres south of the southern kerbline of		
	Gosford Street		
1821	SUSSEX STREET	All Days	All Hours
	(east side)		
	From a point 35.2 metres south of the southern		
	kerbline of Gosford Street to a point 55.8 metres		1
	south of the southern kerbline of Gosford Street		
1822	SUSSEX STREET	All Days	All Hours
	(east side)		
	From a value 80 matrice could of the could am		
	From a point 80 metres south of the southern kerbline of Gosford Street to the northern kerbline		
	of Bridge Street West		
1823	SUSSEX STREET		All Hours
1023	(west side)	All Days	
	From the northern kerbline of Bridge Street West to		
	a point 6 metres north of the northern kerbline of		
	the northern kerbline of Bridge Street West		
1824	SUSSEX STREET	All Days	All Hours
	(west side)	/ 20y0	
	(		
	From a point 78.3 metres north of the northern		
	kerbline of Bridge Street West to the southern		
	kerbline of Gosford Street		
4005			
1825		All Days	All Hours
	(south side)		

From the eastern kerbline of Walpole Street to a		
point 20 metres east of the eastern kerbline of		
Walpole Street		
UNION STREET	All Days	All Hours
(south side)		
From a point 42 metres east of the eastern kerbline		
of Walpole Street to a point 51 metres east of the		
eastern kerbline of Walpole Street		
UNION STREET	All Days	All Hours
(south side)	×	
From a point 78.5 metres east of the eastern		
kerbline of Walpole Street to the western kerbline		
of Molam Close		a j
UNION STREET	All Days	All Hours
(south side)		
From the eastern kerbline of Molam Close to a		
point 22 metres east of the eastern kerbline of		
Molam Close		
UNION STREET	All Days	All Hours
(south side)		
From a point 38 metres east of the eastern kerbline		
of Molam Close to a point 53 metres east of the		
eastern kerbline of Molam Close		
UNION STREET	All Days	All Hours
(south side)		
From a point a 83 metres east of the eastern		
•		
	All Davs	All Hours
. ,		
From the southern kerbline of Union Street to a		
Union Street		
	All Davs	All Hours
(both sides)		
From the northern kerbline of Princes Road to a	200	
point 6 metres north of the northern kerbline of		
	point 20 metres east of the eastern kerbline of Walpole StreetUNION STREET (south side)From a point 42 metres east of the eastern kerbline of Walpole Street to a point 51 metres east of the eastern kerbline of Walpole StreetUNION STREET (south side)From a point 78.5 metres east of the eastern kerbline of Walpole Street to the western kerbline of Molam CloseUNION STREET (south side)From the eastern kerbline of Molam Close to a point 22 metres east of the eastern kerbline of Molam CloseUNION STREET (south side)From a point 38 metres east of the eastern kerbline of Molam Close to a point 53 metres east of the eastern kerbline of Molam CloseUNION STREET (south side)From a point 38 metres east of the eastern kerbline of Molam Close to a point 53 metres east of the eastern kerbline of Molam CloseUNION STREET (south side)From a point a 83 metres east of the eastern kerbline of Molam Close to the western kerbline of Borough RoadWALPOLE STREET (both sides)From the southern kerbline of Union Street to a point 6 metres south of the southern kerbline of Union StreetWALPOLE STREET (both sides)	point 20 metres east of the eastern kerbline of Walpole StreetAll DaysUNION STREET (south side)All DaysFrom a point 42 metres east of the eastern kerbline of Walpole Street to a point 51 metres east of the eastern kerbline of Walpole StreetAll DaysUNION STREET (south side)All DaysFrom a point 78.5 metres east of the eastern kerbline of Walpole Street to the western kerbline of Molam CloseAll DaysUNION STREET (south side)All DaysFrom the eastern kerbline of Molam Close to a point 22 metres east of the eastern kerbline of Molam CloseAll DaysUNION STREET (south side)All DaysFrom the eastern kerbline of Molam Close to a point 22 metres east of the eastern kerbline of Molam CloseAll DaysUNION STREET (south side)All DaysFrom a point 38 metres east of the eastern kerbline of Molam Close to a point 53 metres east of the eastern kerbline of Molam CloseAll DaysUNION STREET (south side)All DaysFrom a point a 83 metres east of the eastern kerbline of Molam Close to the western kerbline of Borough RoadAll DaysWALPOLE STREET (both sides)All DaysFrom the southern kerbline of Union Street to a point 6 metres south of the southern kerbline of Union StreetAll DaysWALPOLE STREET (both sides)All Days

1833	WAVERLEY STREET	All Days	All Hours
	(north-east side)		
	From the southern kerbline of Union Street to the		
	northern kerbline of Chaplin Lane		
1834	WAVERLEY STREET	All Days	All Hours
	(north-east side)		
	From southern kerbline of Chaplin Lane for a		
	distance of 9 metres in a southerly then westerly		
	direction including the turning head		
1835	WAVERLEY STREET	All Days	All Hours
	(north-east side)		
	From the north-western kerbline of Princes Road		
	for a distance of 65 metres in a north then westerly		
	direction following the kerbline including the turning	- 2	
	head		
1836	WAVERLEY STREET	All Days	All Hours
	(south-west side)		
			÷
	From the north-western kerbline of Princes Road to		
	a point 9 metres north of the north-westerly		
	kerbline of Princes Road		
1837	WAVERLEY STREET	All Days	All Hours
	(south-west side)		
	From a point 16.4 metres north of the north-		
	western kerbline of Princes Road to a point 20		
	metres north of the north-western kerbline of		
	Princes Road		×1
1838	WAVERLEY STREET	All Days	All Hours
	(south-west side)		
	From the southern kerbline of Union Street to a		- 21
	point 5 metres south of the southern kerbline of		
	Waverley Street		
1839	WAVERLEY STREET	All Days	All Hours
_	(south- west side)	<b>y</b> -	
	From a point 68 metres south of the southern		
	kerbline of Union Street to a point 73 metres south		
	of the southern kerbline of Union Street		

### (3) The following item is deleted from Schedule 2 - No Loading:

ltem No.	Column 1 Length of Road	Column 2 Days of operation	Column 3 Hours of operation
86	LINTHORPE ROAD PEDESTRIAN AREA (all sides) An area bounded by Linthorpe Road to the south, Wilson Street to the south, Newport Road to the west and Corporation Road to the east	All Days	4.00pm to 10.00am

### (4) The following items are added to Schedule 2 – No Loading:

ltem No.	Column 1 Length of Road	Column 2 Days of operation	Column 3 Hours of operation
134	GILKES STREET – PEDESTRIANISED AREA (all sides)	All Days	10.00am to 4.00pm
	An area bounded by Linthorpe Road (pedestrianised area) to the east, the side of property No 57-67 Linthorpe Road to the north, Newport Crescent to the west and Whin Street to the south		E
135	LINTHORPE ROAD PEDESTRIAN AREA (all sides) An area bounded by Linthorpe Road to the south, Wilson Street to the south, Newport Road to the west and Corporation Road to the east	All Days	10.00am to 4.00pm

# (5) The following item is deleted from Schedule 6 - Parking Places – Specified Class of Vehicle

ltem No.	Column 1 Length of Road	Column 2 Duration	Column 3 Days of operation	Column 4 Hours of operation	Column 5 Class of Vehicle
20	MAPLE STREET (East side)	8am to 6pm	Monday to Saturday	8am to 6pm	Doctors Vehicle
	From a point 136.3m North of the Northern kerb line of Clarendon Rd to a point 141.3m North of that kerb line	8			

# (6) The following items are deleted from Schedule 8A– Parking Places with Charges & Business Permits

ltem No.	Column 1 Length of Road	Column 2 Days of operation	Column 3 Hours of operation	Column 4 Parking Charge & Zone	Column 5 Maximum Waiting Period	Column 6 Return Prohibited
48	SUSSEX STREET – NORTH SECTION (East side) From a point 10.6m South of the Southern kerb line of Gosford St to a point 28.3m South of that kerb line	Monday to Saturday	8am – 6pm	Up to 2 hours- £1.30 Up to 4 hours - £1.90 Up to 10 hours - £2.50 Business permit zone M	10 hours Business Permit Zone M No Time Limit	2 hours
49	SUSSEX STREET – NORTH SECTION (East side) From a point 42.6m South of the Southern kerb line of Gosford St to a point 60.4m South of that kerb line	Monday to Saturday	8am – 6pm	£555 per annum Up to 2 hours- £1.30 Up to 4 hours - £1.90 Up to 10 hours - £2.50 Business	10 hours Business Permit Zone M No Time Limit	2 hours
50	SUSSEX STREET – NORTH SECTION (East side) From a point 74.9m South of the Southern Kerb line to a point 93.2m South of that kerb line	Monday to Saturday	8am – 6pm	business permit zone M £555 per annum Up to 2 hours- £1.30 Up to 4 hours - £1.90 Up to 10 hours - £2.50	10 hours Business Permit Zone M No Time Limit	2 hours

	De la constanción de	
	Business	
	permit	
	zone M	
25	£555 per	
	annum	2

# (7) The following item is added to Schedule 8A - Parking Places with Charges & Business Permits

Item No.	Column 1 Length of Road	Column 2 Days of operation	Column 3 Hours of operation	Column 4 Parking Charge & Zone	Column 5 Maximum Waiting Period	Column 6 Return Prohibited
59	SUSSEX STREET (east side) From a point 11 metres south of the southern kerbline of Gosford Street to a point 35.2 metres south of the southern kerbline of Gosford Street	Monday to Saturday	8am – 6pm	Up to 2 hours- £1.30 Up to 4 hours - £1.90 Up to 10 hours - £2.50 Business permit zone M £555 per annum	10 hours Business Permit Zone M No Time Limit	2 hours

### (8) The following item is deleted from Schedule 9 – Parking Places – Residents

ltem No.	Column 1 Length of Road	Column2 Days of Operation	Column 3 Hours of Operation	Column 4 Zone
73	MAPLE STREET (East side)	Monday to Saturday	8am to 6pm	Н
	From a point 73.7m North of the Northern kerb line of Clarendon Rd to a point 115.4 North of that kerb line	Inclusive		

### (9) The following items are added to Schedule 9 – Parking Places – Residents

Item	Column 1	Column2	Column 3	Column 4
No.	Length of Road	Days of	Hours of	Zone
		Operation	Operation	
154	CHAPLIN LANE	Monday to	8 a.m. to 6	Т
	(both sides)	Saturday inclusive	p.m.	
	From a point 6 metres east of the eastern kerbline of Waverley Street for the remainder of the road in an easterly direction		1	
155	DIAMOND ROAD	Monday to	8 a.m. to 6	Т
	(west side)	Saturday	p.m.	-
	From a point 113 metres north-east of the extended	8		
	northern kerbline of Peel Street to a point 107			
	metres north-east of the extended northern kerbline of Peel Street	Υ.		
156	DIAMOND ROAD	Monday to	8 a.m. to 6	Т
	(west side)	Saturday	p.m.	
	From a point 93 metres north-east of the extended	inclusive		
	northern kerbline of Peel Street to a point 82 metres			
	north-east of the extended northern kerbline of Peel	×		
	Street			
157	DIAMOND ROAD (west side)	Monday to Saturday inclusive	8 a.m. to 6 p.m.	Т
	From a point 76 metres north-east of the extended	Inclusive		
	northern kerbline of Peel Street to a point 64 metres			
	north-east of the extended northern kerbline of Peel			
	Street			
158	DIAMOND ROAD	Monday to	8 a.m. to 6	Т
	(west side)	Saturday inclusive	p.m.	
	From a point 32 metres north-east of the extended			
	northern kerbline of Peel Street to a point 22 metres			
	north-east of the extended northern kerbline of Peel Street			
159	DIAMOND ROAD	Monday to	8 a.m. to 6	T
	(west side)	Saturday inclusive	p.m.	
	From a point 17 metres north-east of the extended			
	northern kerbline of Peel Street to a point 4 metres			
	north-east of the extended northern kerbline of Peel Street	>	Śi.	
160	DIAMOND ROAD	Monday to	8 a.m. to 6	Т
	(west side)	Saturday	p.m.	
	From a point 1 metre south-west of the extended southern kerbline of Peel Street to a point 14			-

	metres south-west of the extended southern kerbline of Peel Street	2		1
161	DIAMOND ROAD (west side) From a point 36 metres south-west of the extended southern kerbline of Peel Street to a point 53 metres south-west of the extended southern kerbline of Peel Street	Monday to Saturday inclusive	8 a.m. to 6 p.m.	Т
162	MAPLE STREET (East side) From a point 120 metres north of the northern kerbline of Clarendon Road to a point 137.7 metres north the northern kerbline of Clarendon Road	Monday to Saturday Inclusive	8am to 6pm	Н
163	MOLAM CLOSE (all sides) From a point 6 metres south of the southern kerbline of Union Street for the remainder of the road	Monday to Saturday inclusive	8 a.m. to 6 p.m.	т
164	PARSONS DRIVE (all sides) From a point 6 metres south of the southern kerbline of Union to a point 6 metres north of the northern kerbline of Princes Road	Monday to Saturday inclusive	8 a.m. to 6 p.m.	Т
165	PRINCES ROAD (north-west side) From a point 46 metres east of the eastern kerbline of Waverley Street to a point 52 metres east of the eastern kerbline of Waverley Street	Monday to Saturday inclusive	8 a.m. to 6 p.m.	т
166	PRINCES ROAD (north-west side) From a point 62 metres east of the eastern kerbline of Waverley Street to a point 69 metres east of the eastern kerbline of Waverley Street	Monday to Saturday inclusive	8 a.m. to 6 p.m.	Т
167	PRINCES ROAD (north-west side) From a point 79 metres east of the eastern kerbline of Waverley Street to a point 85 metres east of the eastern kerbline of Waverley Street	Monday to Saturday inclusive	8 a.m. to 6 p.m.	т
168	<ul><li>PRINCES ROAD (north-west side)</li><li>From a point 95 metres east of the eastern kerbline of Waverley Street to a point 101 metres east of the eastern kerbline of Waverley Street</li></ul>	Monday to Saturday inclusive	8 a.m. to 6 p.m.	Т

169	SUSSEX STREET (east side)	All Days	All Hours	S
	From a point 55.8 metres south of the southern kerbline of Gosford Street to a point 80 metres		· · · ·	
	south of the southern kerbline of Gosford Street			
170	UNION STREET (south side)	Monday to Saturday	8.00am to 6.00pm	т
		Inclusive	0.000	
	From a point 20 metres east of the eastern kerbline of Walpole Street to a point 42 metres east of the			
474	eastern kerbline of Walpole Street		0.00	
171	UNION STREET (south side)	Monday to Saturday Inclusive	8.00am to 6.00pm	Т
	From a point 50 metres east of the eastern kerbline			
	of Walpole Street to a point 78 metres east of the		1.1	
	eastern kerbline of Walpole Street			_
172	UNION STREET	Monday to	8.00am to	Т
	(south side)	Saturday Inclusive	6.00pm	
	From a point 22 metres east of the eastern kerbline			
	of Molam Close to a point 38 metres east of the	×		
173	eastern kerbline of Molam Close UNION STREET	Monday to	8.00am to	Ť
175	(south side)	Saturday	6.00pm	
	From a point 53 metres east of the eastern kerbline			
	of Molam Close to a point 83 metres east of the eastern kerbline of Molam Close		-	
174	WALPOLE STREET	Monday to	8.00am to	Т
	(all sides)	Saturday Inclusive	6.00pm	
	From a point 6 metres south of the southern kerbline of Union Street to a point 6 metres north of			
175	the northern kerbline of Princes Road WOODLANDS ROAD	Monday to	8 a.m. to 6	U
175	(east side)	Friday	p.m.	U
	from a point 13.8 metres south of the southern kerbline of Southfield Road to a point 9.9 metres north of the northern kerbline of Victoria Road.			
176	WOODLANDS ROAD	Monday to	8 a.m. to 6	U
	(east side)	Friday	p.m.	-
	from a point 5 metres south of the southern kerbline of Victoria Road to a point 9.3 metres north of the northern kerbline of Waterloo Road.			

177	WOODLANDS ROAD	Monday to	8 a.m. to 6	U
	(east side)	Friday inclusive	p.m.	
	from a point 7.5 metres south of the southern kerbline of Waterloo Road to a point 10.2 metres north of the northern kerbline of Park Lane.	Inclusive		
178	WOODLANDS ROAD (west side)	Monday to Friday inclusive	8 a.m. to 6 p.m.	U
	from a point 3.8 metres north of the northern kerbline of Park Lane to a point 7 metres south of the southern kerbline of Granville Road.			
179	WOODLANDS ROAD (west side)	Monday to Friday inclusive	8 a.m. to 6 p.m.	U
	from a point 50.5 metres south of the southern kerbline of Waterloo Road to a point 71.9 metres south of the southern kerbline of Waterloo Road			

(10) The following properties are deleted from Schedule 9 part B – Premises for the issue of permits: Number 113 Borough Road, numbers 178 – 184 Borough Road

(11) The following items are added to Schedule 9 part B – Premises for the issue of permits: numbers 1-18 Bunting Court, numbers 1-8 Chaplin Lane, numbers 1-18 Molam Close, numbers 1-31 Parsons Drive

(12) The following items are deleted from Schedule 9A – part A – Parking Places – Permits with Limited Waiting;

ltem No.	Column 1 Length of Road	Column 2 Days of operation	Column 3 Hours of operation	Column 4 Maximum period of waiting	Column 5 Return prohibited	Column 6 Zone & Parking charge
471	WAVERLEY STREET – SECTION ACCESSED OFF PRINCES ROAD (south-west side) From a point 9 metres north-west of the north-western kerbline of the north-western kerbline of Princes Road to a point 48.5 metres north-west of	Monday to Friday inclusive	8 a.m. to 6 p.m.	45 minutes	2 hours	P Residents & 2 Generic Visitor Permits Free, Business Permits £80 per annum.

	the north-western					
	kerbline of Princes					
472		Mandayta	0 a m ta C	AE minutes	0 haven	D De side ets 8 0
412	WAVERLEY STREET- SECTION ACCESSED OFF PRINCES ROAD	Monday to Friday inclusive	8 a.m. to 6 p.m.	45 minutes	2 hours	P Residents & 2 Generic Visitor Permits Free,
	(north-east side)					Business
ð.	From a point 53.5 metres north-west of the north-western kerbline of Princes Road for the remainder of the road in an easterly direction					Permits £80 per annum.
473	WAVERLEY STREET-	Monday to	8 a.m. to 6	45 minutes	2 hours	P Residents & 2
475	SECTION ACCESSED OFF UNION STREET (north -east side) From a point 36 metres south-east of the	Friday inclusive	p.m.	40 minutes	2 nours	Generic Visitor Permits Free, Business Permits £80 per annum.
	south-eastern kerbline					
	of Union Street to a					
	point 68 metres south-	,				z 2
	east of the south- eastern kerbline of Union street				7	
474	WAVERLEY STREET-	Monday to	8 a.m. to 6	45 minutes	2 hours	P Residents & 2
	SECTION ACCESSED OFF UNION STREET	Friday inclusive	p.m.			Generic Visitor Permits Free,
	(south -west side) From a point 5 metres south-east of the			14		Business Permits £80 per annum.
	south-eastern kerbline of Union Street to a point 22.5 metres					
	south-east of the south-eastern kerbline					
175	of Union Street		0 0 0 0	45	0 h a una	D D side sta 0.0
475	WAVERLEY STREET- SECTION ACCESSED OFF UNION STREET	Monday to Friday inclusive	8 a.m. to 6 p.m.	45 minutes	2 hours	P Residents & 2 Generic Visitor Permits Free,
	(south - west side) From a point 37 metres south-east of	c				Business Permits £80 per
	the south-eastern kerbline of Union		2 2			annum.

Street to a point 72	
metres south-east of	
the south-eastern	
kerbline of Union	
Street	

(13) The following items are added to Schedule 9A – part A – Parking Places – Permits with Limited Waiting;

ltem No.	Column 1 Length of Road	Column 2 Days of operation	Column 3 Hours of operation	Column 4 Maximum period of waiting	Column 5 Return prohibited	Column 6 Zone & Parking charge
502	WAVERLEY STREET (south-west side) From a point 9 metres south of the southern kerbline of Union Street to a 68 metres south of the southern kerbline of Union Street	Monday to Friday inclusive	8 a.m. to 6 p.m.	45 minutes	2 hours	P Residents & 2 Generic Visitor Permits Free, Business Permits £80 per annum.
503	WAVERLEY STREET (south-west side) From a point 73 metres south of the southern kerbline of Union Street to a point 80 metres south of the southern kerbline of Union Street	Monday to Friday inclusive	8 a.m. to 6 p.m.	45 minutes	2 hours	P Residents & 2 Generic Visitor Permits Free, Business Permits £80 per annum.
504	WAVERLEY STREET (south-west side) From a point 9 metres north of the north- western kerbline of Princes Road to a point 16.4 metres north of the north-western kerbline of Princes Road	Monday to Friday inclusive	8 a.m. to 6 p.m.	45 minutes	2 hours	P Residents & 2 Generic Visitor Permits Free, Business Permits £80 per annum.
505	WAVERLEY STREET (south-west side) From a point 20 metres north of the north-western kerbline	Monday to Friday inclusive	8 a.m. to 6 p.m.	45 minutes	2 hours	P Residents & 2 Generic Visitor Permits Free, Business

of Princes Road to a	Permits £80 per
point 60.5 metres north	annum.
of the north-western	
kerbline of Princes	
Road	

### SECOND SCHEDULE

The following Schedules of The Council of the Borough of Middlesbrough (Traffic Movements) (Consolidation) Order 2022 are amended as follows:

(1) The following items are added to Schedule 2 – Part I – Prohibition of Driving – Any Vehicle:

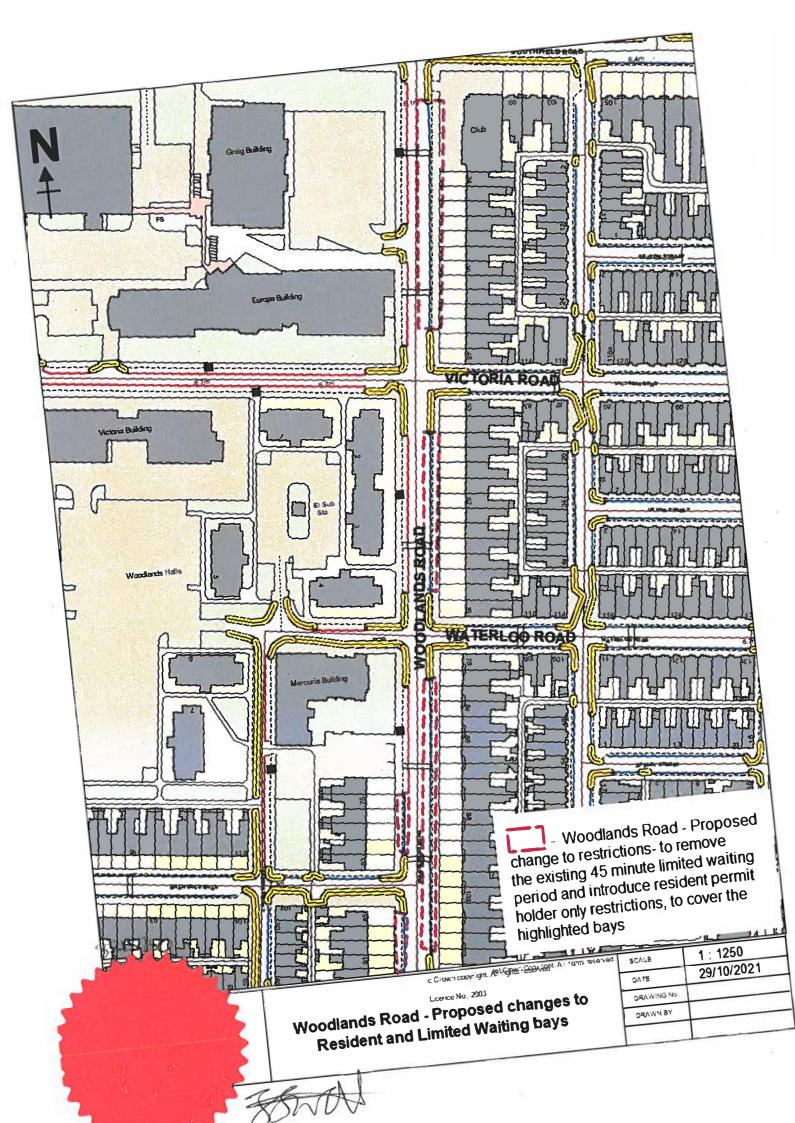
Item No.	Column 1 Length of Road	Column 2 Exemptions
84	Commercial Street from a point 10 metres east of its junction with the eastern kerbline of Pioneering Way to its junction with the western kerbline of Vulcan Street, a distance of 93 metres in an easterly direction.	See Article 16 (2)(a)(c)(e) and pedal cycles
85	Diamond Road from the northern kerbline of Princes Road for a distance of 19 metres in a northerly direction.	See Article 16 (2)(a)(c)(e) and pedal cycles
86	Grange Road from a point 8 metres west of its junction with the western kerb line of Elder Court for a distance of 7 metres in a westerly direction.	See Article 16 (2)(a)(c)(e) and pedal cycles

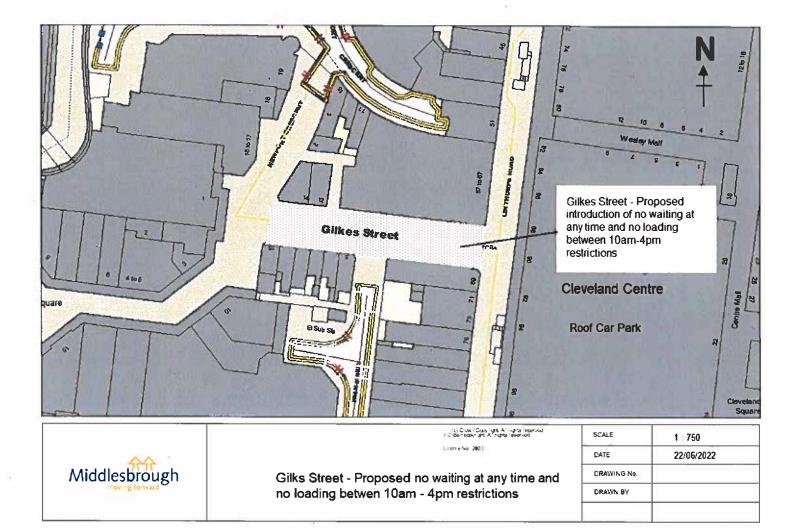
### (2) The following item is added to Schedule 11 – Prohibition of Left-Hand Turn:

Item No	Column 1	Column 2	Column 3
	From	<u>Into</u>	Exemptions
5.	B1380 Low Lane (westbound)	A174 Parkway	-
		(eastbound)	
		Exit Slip Road	

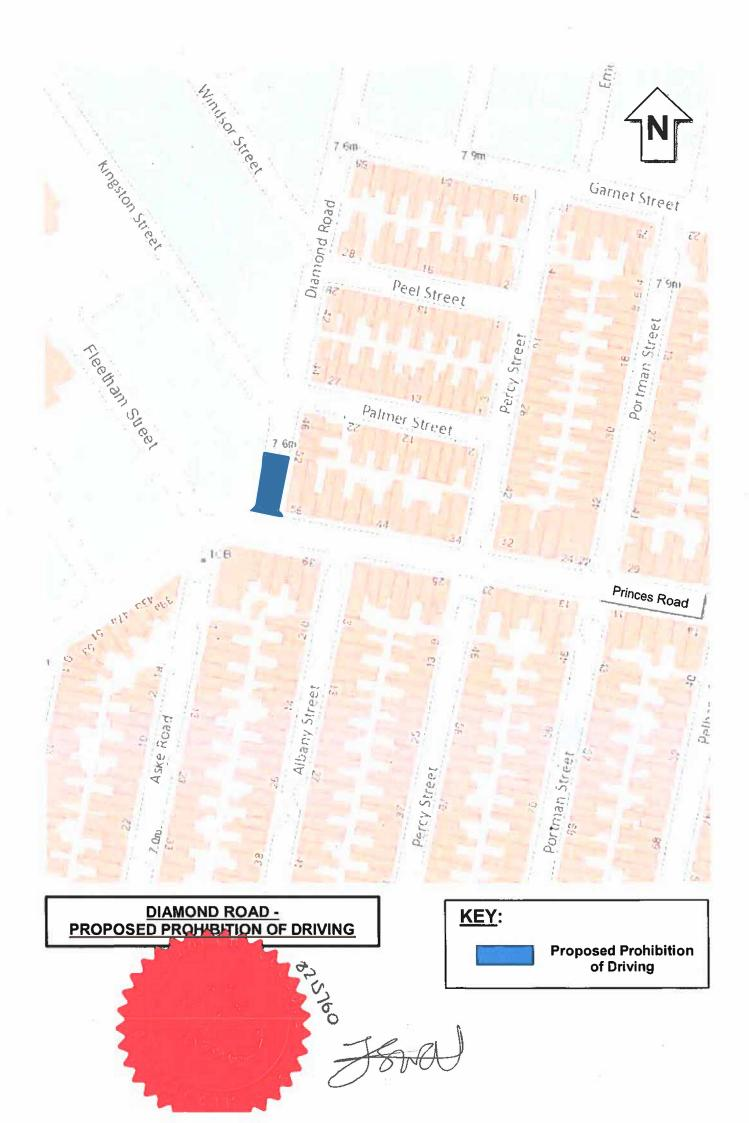
### (3) The following item is added to Schedule 12 – Prohibition of Right-Hand Turn:

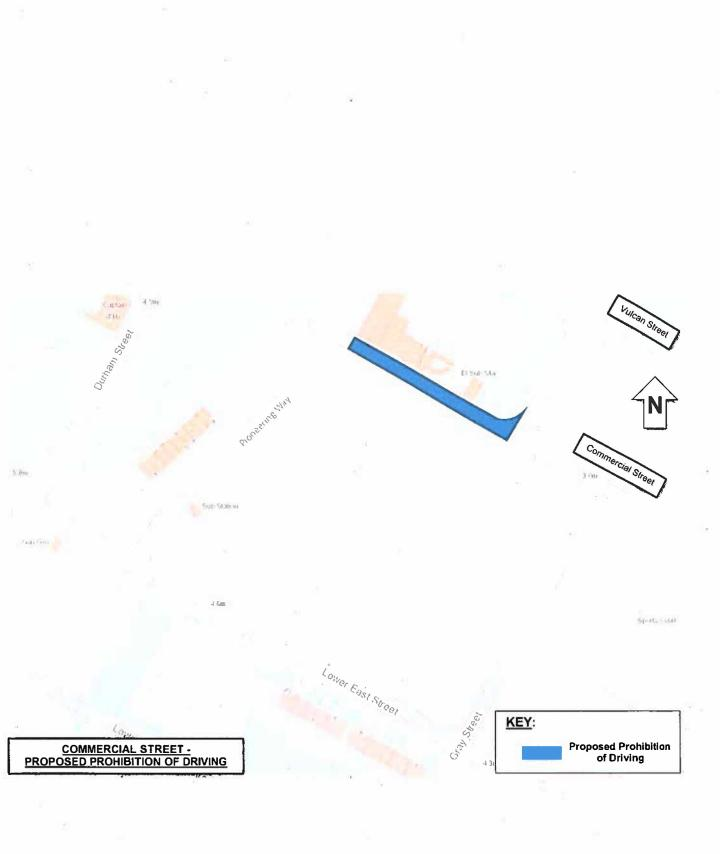
Item No	Column 1 From	Column 2 Into	Column 3 Exemptions
34.	B1380 Low Lane (eastbound)	A174 Parkway	-
		(eastbound)	
		Exit Slip Road	













Int

